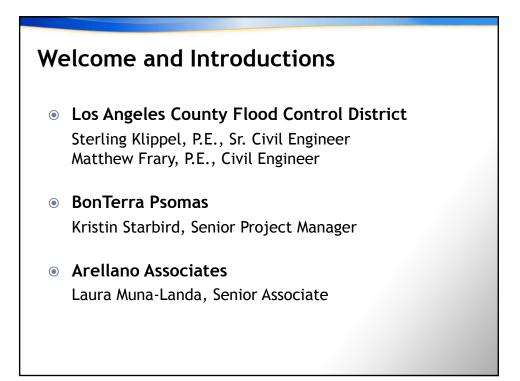


Initial Study/Mitigated Negative Declaration

LOS ANGELES COUNTY DEPARTMENT OF PUBLIC WORKS

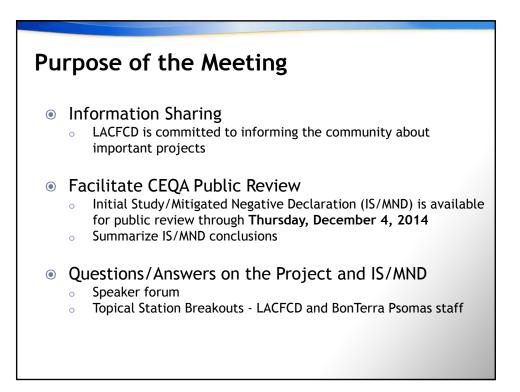
PUBLIC INFORMATION MEETING NOVEMBER 5, 2014



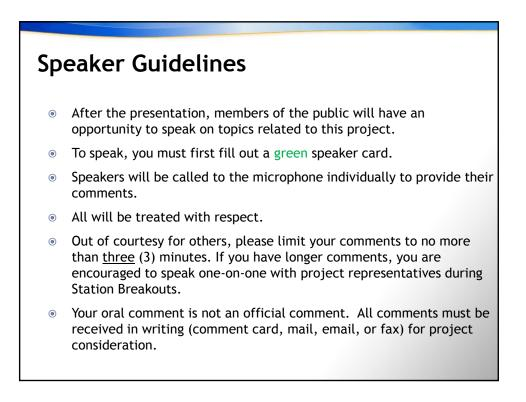


Public Information Meeting Agenda

- Purpose of the Meeting and Meeting Format
- Ios Angeles County Flood Control District Overview
- Regional Background/Project Overview
- Project Details for Each Component
- California Environmental Quality Act (CEQA) Purpose
- Summary of Mitigated Negative Declaration (MND)
- Project Status and Next Steps
- Questions/Answers

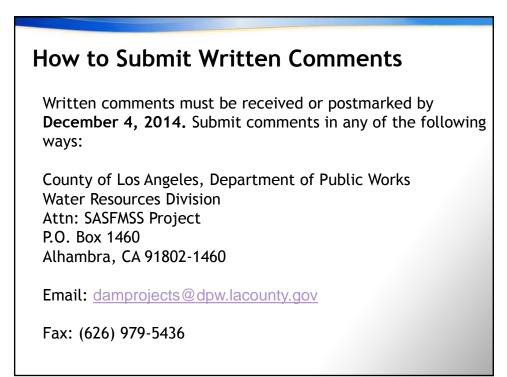


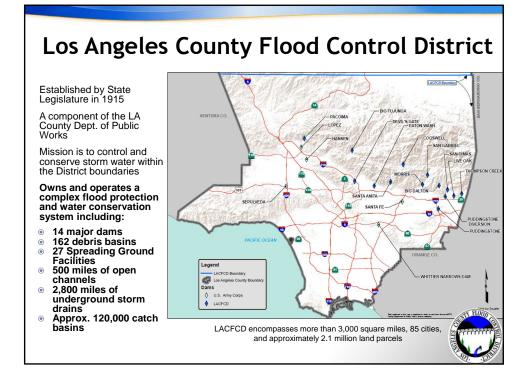
Speaker Card and Comment Card			
CPLEASE PRINT) Name:Address;Address;			
Phone Number:	SANTA ANITA STORWMWATER FLOOD MANAGEMENT & SEISMIC STRENGTHENING PROJECT INITIAL STUDY/MITIGATED NEGATIVE DECLARATION NOVEMBER 5, 2014 Name:Address: Address: Phone Number:E-Mail: COMMENTS:		
	Comments on the IS/MND should be sent to LACFCD and be postmarked by Thursday, December 4 , 2014. Comments can be mailed, emailed to damprojects@dpw.laccounty.gov or faxed to (529) 979-5436. Emailed and faxed comments should include "SASFMSS Project" in the subject line.		

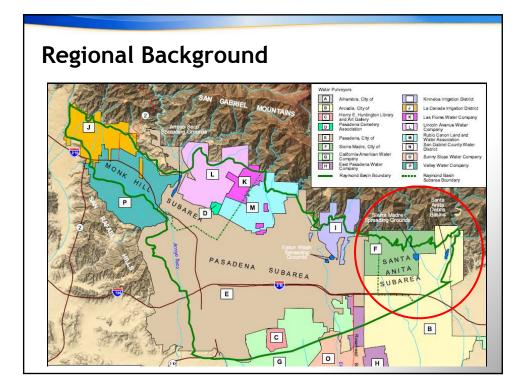


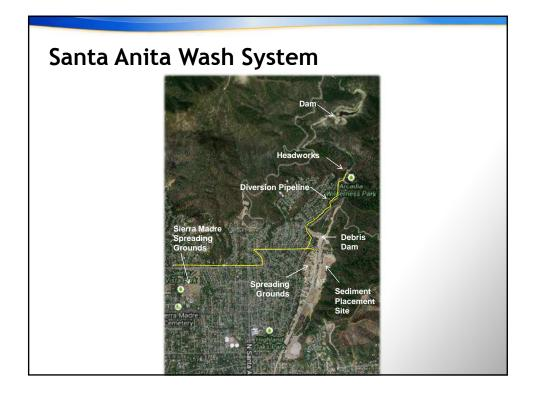
Written Comment Guidelines

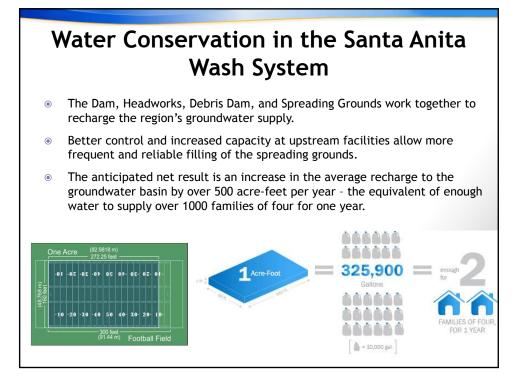
- All comments must be received in writing for project consideration.
- All comments received will become public record.
- Please limit comments to concerns/questions related to the SASFMSS Project and include "SASFMSS Project" in the subject line of your written comment.
- Comments should focus on the proposed findings and commenters are encouraged to:
 - Identify the specific effect
 - Explain why it is believed the effect would occur
 - Explain why it is believed the effect would be significant
 - Provide any data or information to support reasonable assumptions
 - Suggest mitigation measures which would address those significant effects

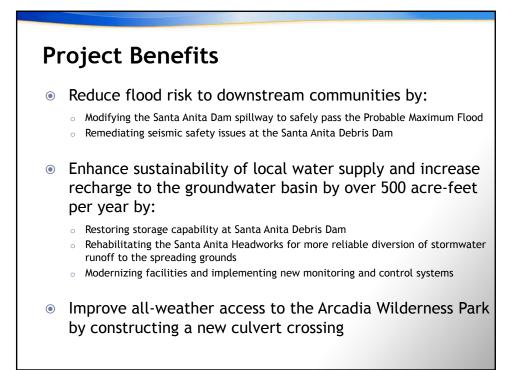















Project Ove	rview		
	ents (year completed): largement and Enhancement tion/Outlet Tower Project (20		
Headworks Improvem	e IS/MND: ation and Improvements Proje ent Project (including new Cu trengthening and Enlargemen	lvert Crossing)	
Other Current Project Co Spreading Grounds En	mponents: largement and Enhancement	Project Phase 2	
Proposition 1E grant		\$20 M	
(Disaster Preparedness and Flood Prevention Bond Act of 2006)		\$20 M	
90% LACECD		\$20 M \$18 M	
90%	LACFCD	\$10 M	
10%	City of Arcadia City of Sierra Madre	\$864,126 \$900,938	
	Raymond Basin Mgmt Board	\$234,936	
Total Project Cost		<u>\$40 M</u>	



Project Details - Headworks

The headworks levee currently can wash out during larger storms. Improvements will:

- Increase levee height and armor the slopes
- Widen the bypass channel
- Install a rubber diversion structure
- Install electric motor operated gates and control systems



Project Details - Culvert Crossing

View Simulation

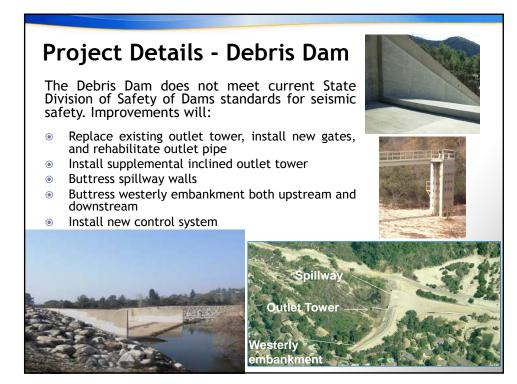


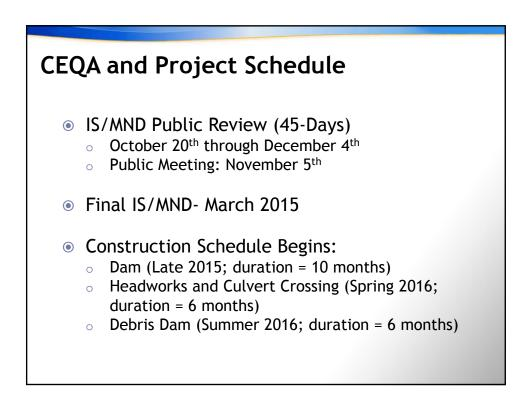
An existing corrugated metal pipe culvert crossing allows access to the Arcadia Wilderness Park. Overtopping occurs approximately once every 2-3 years.

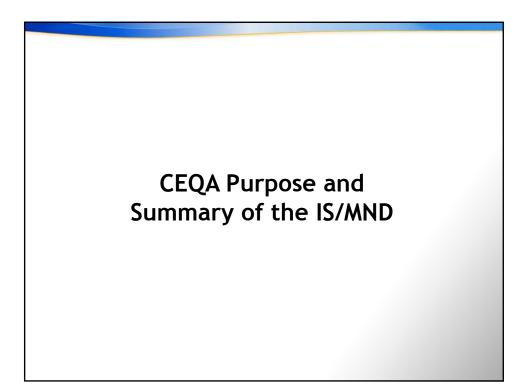


Proposed pre-cast concrete culvert crossing will be an open span

- Open span will allow for higher storm flows
- Widening will allow for emergency vehicles to safely access the Park









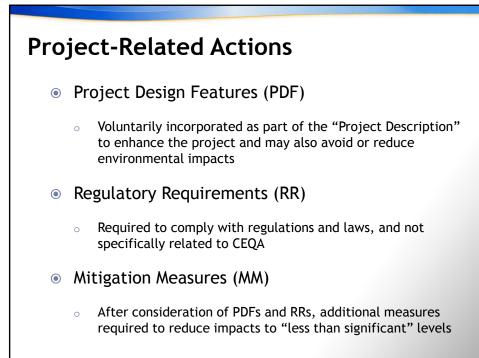
- Inform decision-makers and public about potentially significant environmental effects;
- Identify ways to avoid or significantly reduce environmental impacts;
- Prevent significant avoidable impacts through feasible alternatives and/or mitigation; and
- If a project is approved with significant impacts, disclose to the public the reasons why.

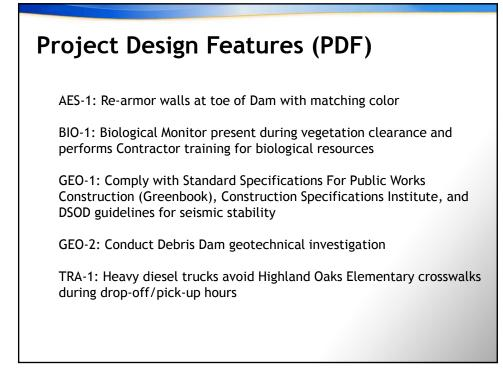
Roles and Responsibilities

• Lead Agency (LACFCD):

- o Independently review and analyze all reports
- Circulate a CEQA document that reflects its independent judgment
- Consider approval of the Project and the IS/MND
- Environmental Consultant (BonTerra Psomas):
 - Hired by the LACFCD to provide objective expert analysis
 - Works on behalf of the LACFCD staff to prepare the IS/MND
 - Does not advocate for any particular position





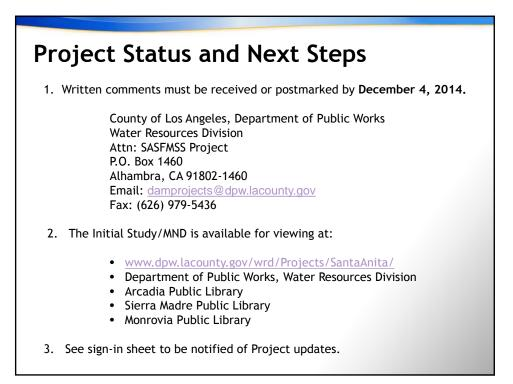


Regulatory Requirements (RR)

AQ-1: SCAQMD Rule 403 (Fugitive Dust Reduction) AQ-2: SCAQMD Rule 402 (Nuisance) CUL-1: Archaeological evaluation if resources found CUL-2: Contact coroner if human remains are found HAZ-1: CCR Title 22 (Hazardous Material Use, Disposal, Storage) HYD-1: NPDES Permit (Storm Water Quality-SWPPP) HYD-2: Clean Water Act (WDRs to Protect Beneficial Uses) USE-1: Special Use Permit application to USFS for Dam NOI-1: Comply with County/Arcadia Noise Ordinance TRA-1: Comply with Title 16 (Highway), Caltrans permit TRA-2: Comply with Greenbook- Traffic Control TRA-3: Helipad compliance with FAA, Caltrans, ALUC UTL-1: C&D Recycling and Reuse Plan



- AES-1: Replace sycamore trees within 100-feet of original location
- BIO-1: Tree Protection, Monitoring, and Replacement
- BIO-2: Pre-dewatering relocation of special status turtles/snakes
- BIO-3: Migratory Bird Treaty Act nest protection
- BIO-4: Exclusionary measures for bat roosting
- BIO-5: Regulatory Permits (USACE, RWQCB, CDFW)
- HAZ-1: Health and Safety Plan (emergency response protocols)
- HAZ-2: Fire Protection Plan (fire avoidance and evacuation)
- NOI-1: BMPs- distance from sensitive receptors
- NOI-2: Notification of schedule and complaints manager
- NOI-3: Noise Barrier at Debris Dam
- NOI-4: Restrict large equipment near occupied residence





Speaker Guidelines

- After the presentation, members of the public will have an opportunity to speak on topics related to this project.
- To speak, you must first fill out a green speaker card.
- Speakers will be called to the microphone individually to provide their comments.
- All will be treated with respect.
- Out of courtesy for others, please limit your comments to no more than <u>three</u> (3) minutes. If you have longer comments, you are encouraged to speak one-on-one with project representatives during Station Breakouts.
- Your oral comment is not an official comment. All comments must be received in writing (comment card, mail, email, or fax) for project consideration.

Speaker Card and Comment Card			
PRINT CPLEASE PRINT Mamer Affiliation (if any) Addressr City, State, and Zipr			
Phone Number:	SANTA ANITA STORWMWATER FLOOD MANAGEMENT & SEISMIC STRENCTHENING PROJECT INITIAL STUDY/MITIGATED NEGATIVE DECLARATION NOVEMBER 5, 2014 Name: Address Phone Number:E-Mail: COMMENTS:		
	Comments on the IS/MND should be sent to LACFCD and be postmarked by Thurday, December 4 , 2014 . Comments can be mailed, emailed to damprojects@daw.lacounty.gov or faxed to (622) 977-5436. Emailed and faxed comments should include "SASFMSS Project" in the subject line.		